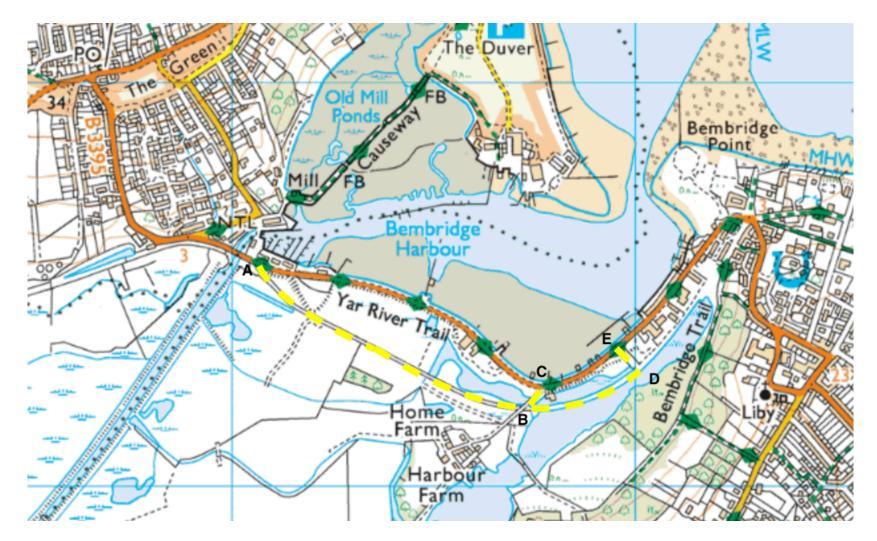
APPENDIX 2



Appendix 2, Item 1 - OS Map Representation of the path subject to the application (yellow dashed lines AB, BD, DE, and BC)

Appendix 2, Item 2

Site Photographs 1 - 18 (labels/points as per application map; yellow marking up is for indication/explanation purposes only)



Photograph 1: Point A with "no public right of way" sign in background (see photographs 15 and 16)



Photograph 2 – Section of A-B (1) start of claimed route after leaving the road




Photograph 3: Section of A-B (2)



Photograph 4: Section A-B (3)




Photograph 5: Point B (at end of section A-B)




Photograph 6: B to D



Photograph 7: section of B-D



Photograph 8: Point D (1)



Photograph 9: Point D (2)



Photograph 10: Point E and direction of claimed route (towards D)




Photograph 11: Section E-D



Photograph 12: Point C



Photograph 13: Section of C-B



Photograph 14: towards the end of section C-B



Photograph 15: "no public right of way" sign referred to in photograph 1



Photograph 16: "no public right of way" sign referred to in photograph 1



Photograph 17: additional view of section D-E (1)



Photograph 18: additional view of section D-E (2)